

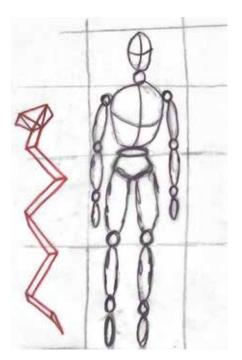
DUAPES

QDACEQ

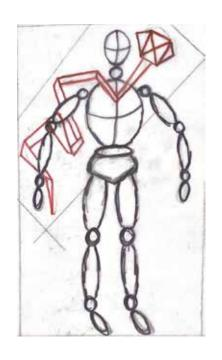
PORTFOLIO

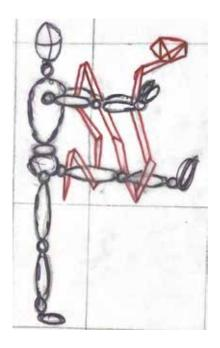
Burak İşılak

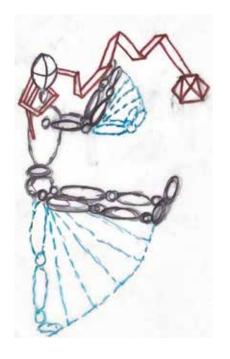
MODULOR IN-ACTION-I

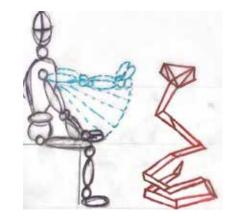


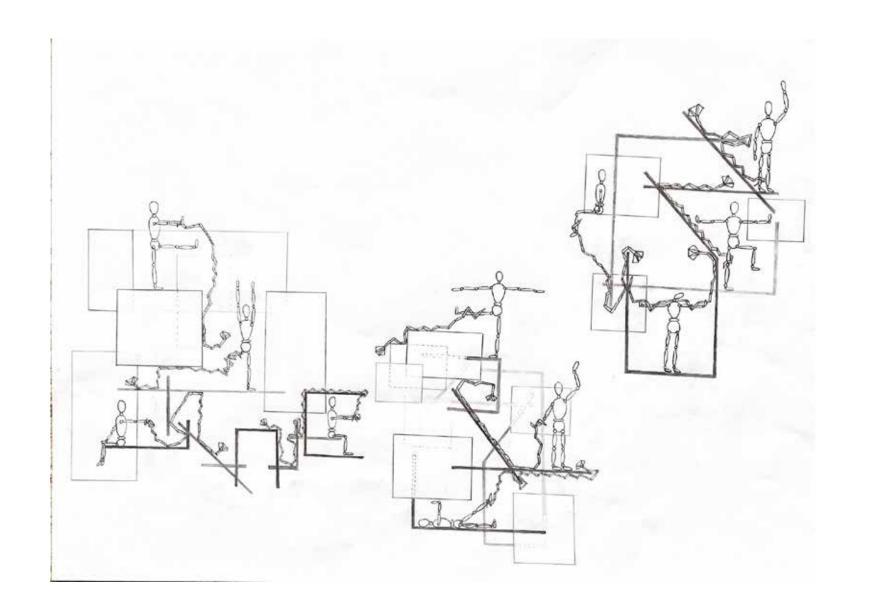















Adjusted and revised the sections to include body figures in the variety of postures that we studied on a consistent scale. Recalling the discussions on the spatial experiences in the drawings and diagrams, consider the number of bodies and postures in reference to


- different levels of enclosure
- definition, variation and control of spaces
- leveling of surfaces
- •relations and interrelations of spaces


MODULOR IN-ACTION-II











IN-SITU MAPPING



#extracts
#layers
#borders



Sandra Sa

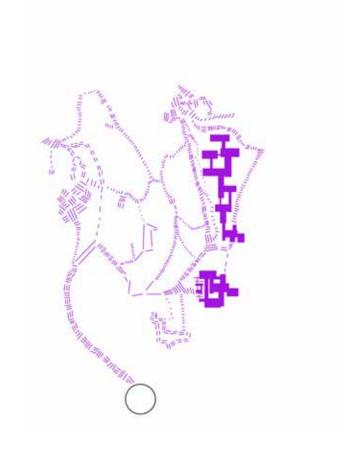




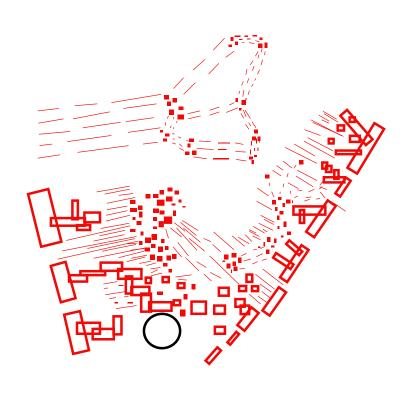
#objects
#movement

FIELD AND SCAPES

Field-I

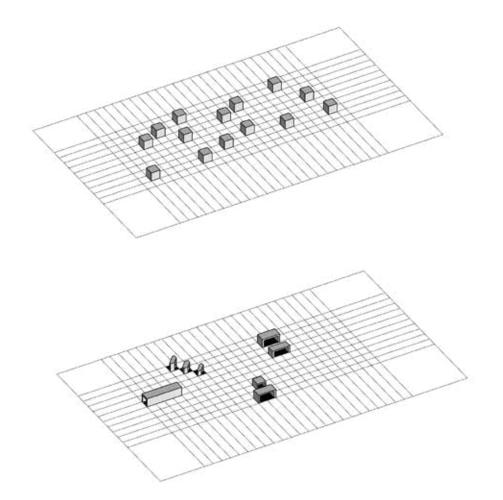






FIELD AND SCAPES

Field-II / Projections








DIFFERENT LEVELS OF HEIGHT

FIELD - PROJECTIONS


BORDERS

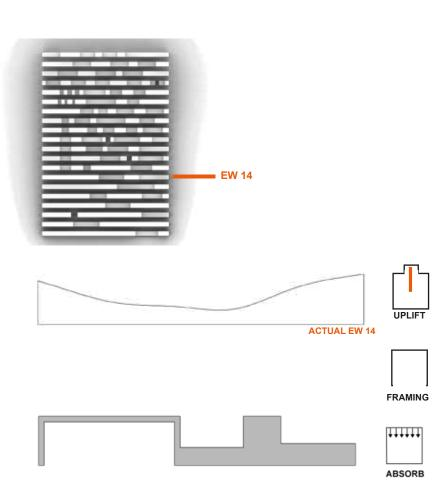
created by the clusters of waste and variations of levelling



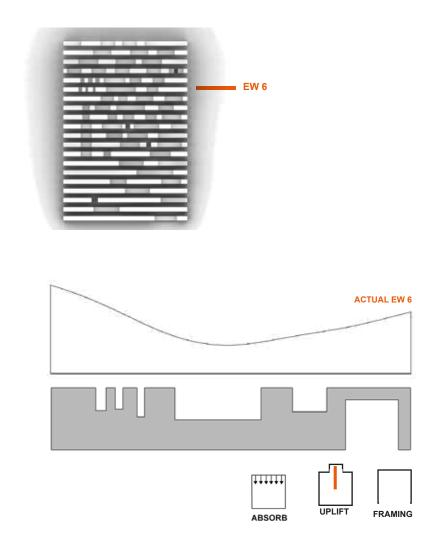


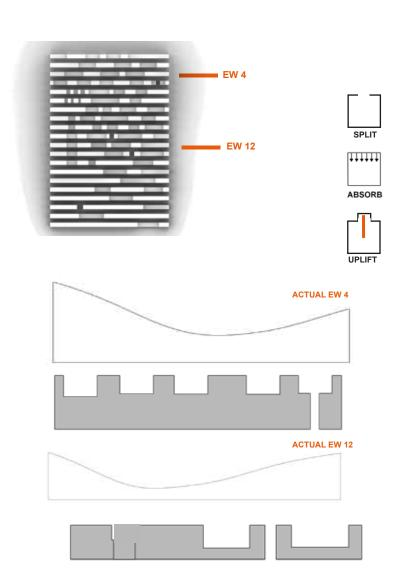






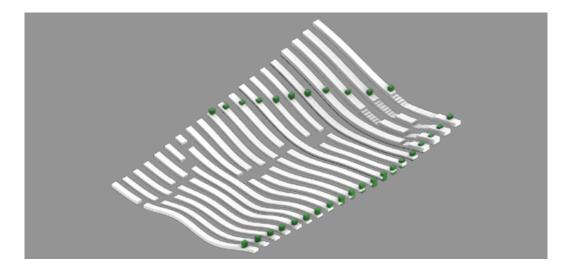
FIELD - PROJECTIONS





FIELD - PROJECTIONS/ revised

BORDERS / Man made



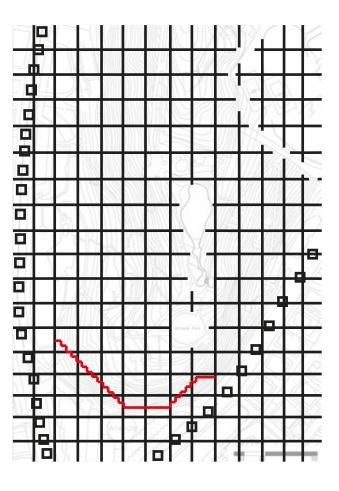
In this field, man made borders which are the extracts of layers of collected data. The way that operations are applied according to features of site.

FRACTURE was applied for closed, forbidden to enter or dangerous areas.(Botanical Garden, Pool and British Embassy)

TERRACE was used for the areas where are enveloped, encapsulated and bordered. (Atakule)

INSERT was used for the borders which are created by the streets of Botanik Park has. These are continuos but invisible through the surroundings of park as well as isolating the field from the outside of the park.





FIELD - PROJECTIONS/ revised

